DOI: 10.15838/esc.2022.1.79.7 UDC 332.122:911.6(571.65), LBC 65.9(2Rus) © Gal'tseva N.V., Favstritskaya O.S., Sharypova O.A.

## Substantiation for Including Municipalities of the Magadan Oblast in the Arctic Zone of the Russian Federation



Natal'ya V. GAL'TSEVA North-East Interdisciplinary Scientific Research Institute N.A. Shilo, Far East Branch, Russian Academy of Sciences Magadan, Russian Federation e-mail: galtseva@neisri.ru ORCID: 0000-0002-2163-418X; ResearcherID: ABF-1691-2020



Oksana S. FAVSTRITSKAYA North-East Interdisciplinary Scientific Research Institute N.A. Shilo, Far East Branch, Russian Academy of Sciences Magadan, Russian Federation e-mail: favstritskaya@neisri.ru ORCID: 0000-0002-3558-032X



Ol'ga A. SHARYPOVA North-East Interdisciplinary Scientific Research Institute N.A. Shilo, Far East Branch, Russian Academy of Sciences Magadan, Russian Federation e-mail: sharypova@neisri.ru ORCID: 0000-0001-5402-820X

**For citation:** Gal'tseva N.V., Favstritskaya O.S., Sharypova O.A. (2022). Substantiation for including municipalities of the Magadan Oblast in the Arctic zone of the Russian Federation. *Economic and Social Changes: Facts, Trends, Forecast*, 15(1), 128–147. DOI: 10.15838/esc.2022.1.79.7

Abstract. The relevance and significance of the study are determined by the following: the analysis of international and Russian practices of establishing borders of the Arctic zone, trends and their changes observed in recent years in Russia, the study of the characteristics of economic activity in the Arctic, the adoption of the federal law to support business activities in the Arctic zone of the Russian Federation. The purpose of the work is to substantiate the inclusion of a number of such municipalities of the Magadan Oblast as Severo-Evensky, Omsukchansky, Srednekansky and Susumansky urban districts in the Arctic zone of the Russian Federation. The reason is the similarity of their natural, climatic and geographical characteristics with the Arctic regions, identity of the socio-economic development problems, unity of the Magadan Oblast municipalities and the Arctic regions of the Far Eastern Federal District by a common infrastructure. Scientific novelty of the study lies in proving the homogeneity of the conditions of the Magadan Oblast districts and the Arctic regions using the selected criteria. On the example of the project on the development of the Omolon iron-ore cluster, we assessed the effectiveness of its implementation for investors, considering the measures of state support in the Arctic zone of the Russian Federation. Thus, resource savings for the investor, taking into account the Arctic benefits, are more than twice as much as the savings from the use of the preferential economic zone regime in the Magadan Oblast. The research findings formed the basis of the expert conclusion on the expediency of inclusion of a part of the territory of Magadan Oblast into the Arctic zone of the Russian Federation, which will help create favorable conditions for investors in the development of natural resource potential, as well as ensure socio-economic development of the entire region.

**Key words:** Arctic regions, Arctic, Arctic zone of the Russian Federation, Magadan Oblast, borders of the Arctic zone, Arctic benefits.

#### Acknowledgments

The research was carried out within the framework of the research topic of the North-East Interdisciplinary Scientific Research Institute N.A. Shilo, Far East Branch, Russian Academy of Sciences, state registration no. 121031700303-9 "Scientific foundations of spatial and structural transformation of socio-economic systems in the Far North-East of Russia" with partial support of the grant from the Ministry of Education of the Magadan Oblast in the form of a subsidy from the regional budget no. 98 dated October 28, 2021.

#### Introduction

The development of the Arctic territories has been in the focus of attention of specialists in various fields for many years. Active discussions are going on around the issue concerning the search for a unified approach to classifying land territories as part of the Arctic zone. The fundamental factors that distinguish an area as pertaining to the Arctic include its location beyond the border of the Arctic Circle and access to the Arctic Ocean. Each state that geographically belongs to the Arctic has its own specific features, according to which, in exceptional cases, the borders of their Arctic land territories have been expanded in order to increase the scale of state support for development of the Arctic zone.

The land borders of the Arctic zone of the Russian Federation (AZRF) have changed several times. The Decree of the RF President "On the land territories of the Arctic zone of the Russian Federation"<sup>1</sup> was amended three times, expanding the borders of the Russian Arctic. The latest changes are recorded in the Federal Law "On state support for investment activities in the Arctic zone of the Russian Federation"<sup>2</sup>. Even at the stage of its development, the draft law prompted some RF regions to substantiate the inclusion of new territories (municipalities) in the Russian Arctic. Such activity is due to a large-scale list of tax and customs benefits and preferential regulation of labor relations provided for residents of the Russian Arctic (Khodachek, 2021).

The Magadan Oblast, a subarctic region, the northern part of which borders on the Arctic uluses of the Republic of Sakha (Yakutia) and Chukotka Autonomous Okrug, is working to substantiate the inclusion of part of its territory in the Russian Arctic. This is explained by the fact that the climatic, geographical and other conditions of the four municipal formations within the Magadan Oblast (Severo-Evensky, Omsukchansky, Srednekansky and Susumansky urban okrugs) are similar to those in the Russian Arctic.

In the present paper, we do not intend to study in detail all the efforts undertaken by government agencies and research organizations to determine the composition of the Russian Arctic and to develop criteria for its allocation. These issues have already been covered in the works of leading Russian scientists (Zhukov et al., 2018; Lukin, 2019; Pilyasov et al., 2018).

Since the Arctic border can be used for different purposes, there are no officially approved criteria and their values. We are primarily interested in the Arctic as an object of state administration, a set of subjects (territories) and their socio-economic development. The main objectives of the work are to generalize the currently used and proposed scientific criteria for the allocation of the Arctic land zone and, on the basis of empirical natural and economic material, to prove the compliance of four municipalities of the Magadan Oblast with these criteria in order to include them in the Russian Arctic so that they could get new development opportunities.

The information base included laws and regulations of the Russian Federation, Federal State Statistics Service data, materials of the Ministry of Natural Resources and Ecology of the Magadan Oblast, materials of the Magadan branch of the Territorial Fund of Geological Information for the Far Eastern Federal District, and publications of domestic and foreign scientists.

# Review of approaches and criteria for the allocation of the boundaries of the Arctic land zone

World practice has no uniform official criteria for determining the land borders of the Arctic zone. Until the mid-1660s, the borders were allocated quite conditionally. The North was presented as the Arctic plus the sub-Arctic. Foreign authors most often considered the territory of the North and the Arctic through a list of administrative-territorial formations (Zhukov et al., 2018).

For example, economic geographer Louis-Edmond Hamelin determined the nordicity of Canada's regions based on *a comprehensive assessment of ten physical-geographical and economic-geographical features* (Soldatkin et al., 2002): geographical latitude of the area, summer and winter temperatures, duration of seasonal soil freezing, precipitation, forest cover, transport accessibility, population density, economic development. British scientists T. Armstrong, G. Rogers, and G. Rowley (Armstrong et al., 1978) also proceed from *the set of natural and economicgeographical factors* in determining the North and

<sup>&</sup>lt;sup>1</sup> Presidential Decree 296 "On the land territories of the Arctic zone of the Russian Federation", dated May 2, 2014 (as amended by Presidential Decree 287, dated June 27, 2017, Presidential Decree 220, dated May 13, 2019, Presidential Decree 164, dated March 5, 2020). Available at: http://www.kremlin.ru/acts/bank/38377

<sup>&</sup>lt;sup>2</sup> Federal Law 193-FZ "On state support for investment activities in the Arctic zone of the Russian Federation", dated July 13, 2020. *Rossiyskaya gazeta* (rg.ru). Available at: https://rg.ru/2020/07/16/193-fz-ob-arkticheskoy-zone-dok.html

the Arctic. According to American scientists G. Osherenko and O. Young, *Arctic territories include those located north of 60^{\circ}N*, but in some cases – much further south (Osherenko et al., 1989).

The Encyclopedia of the Arctic (editor – Professor of Social Anthropology Mark Nuttall) provides the following mandatory criteria for determining the Arctic: high latitude, long winter, short and cool summer, little precipitation, permafrost, frozen lakes and sea in winter, absence of trees (Nuttall, 2005). The Encyclopaedia Britannica states that Arctic conditions are also found far south of the Arctic Circle, and the division into sub-Arctic and Arctic regions shows the distribution of permafrost, glaciers and other indicators (Ingold et al., 2019).

The Arctic Council<sup>3</sup> considers that the border of the Arctic is a line proposed by the developers of the Conservation of Arctic Flora and Fauna (CAFF) project on the basis of a set of natural characteristics. There are no severe restrictions on national approaches in this matter.

"None of the ways of defining the Arctic is satisfactory for all purposes ..." (Nuttall, 2005). The frontiers of the Arctic are being shifted so that certain territories could obtain state support. Thus, Canada, when determining the borders of the Arctic, is guided by the border of 60°N. The USA, taking into account political and economic factors, considers that the Arctic zone includes territories north of the Arctic Circle and south of it. The entire state of Alaska is part of the Arctic, although its southern point is located at almost 53°N. In Norway, there is no definition of Arctic territories in national regulatory legal acts; the Arctic territory is allocated only when conducting offshore operations related to oil and gas production: areas of the Norwegian Sea north of 65°N. In Denmark, the island of Greenland, recognized as part of the Arctic, extends southward to almost 58°N.

In Russia in Soviet times, the North was represented by the regions of the Far North (localities equated to it) and the Arctic regions, which, in turn, were determined by a secret list (Pilyasov et al., 2018). As environmental conditions were changing and new technologies emerging, the Arctic economy at the present stage has increased the number of functions<sup>4</sup> due to the addition of the mineral resources and transport functions (the Northern Sea Route (NSR)). Taking into account the fulfillment of these new functions in the future, the discussion about the borders of the Arctic is taking place both at the international, national and regional levels.

The legislative basis for the state regulation of the development of the Russian Arctic is currently represented by Presidential Decree 164 "On the fundamentals of the state policy of the Russian Federation in the Arctic for the period up to 2035", dated March 5, 2020; Presidential Decree 645 "On the strategy for development of the Arctic zone of the Russian Federation and ensuring national security for the period up to 2035", dated October 26, 2020; RF Government Resolution 484 "On approval of the state program of the Russian Federation "Socio-economic development of the Arctic zone of the Russian Federation", dated March 30, 2021. The territory of the Arctic zone is defined by Presidential Decree 296 "On the land territories of the Arctic zone of the Russian Federation"<sup>5</sup> (hereinafter – Presidential Decree 296) and the Federal Law "On state support for entrepreneurial activity in the Arctic zone of the Russian Federation"<sup>6</sup> (Fig. 1).

<sup>&</sup>lt;sup>3</sup> An authoritative Arctic international organization.

 $<sup>^{\</sup>rm 4}\,$  The Arctic performs three functions: military, social and environmental.

<sup>&</sup>lt;sup>5</sup> Presidential Decree 296, dated May 2, 2014. Available at: https://docs.cntd.ru/document/499093267

<sup>&</sup>lt;sup>6</sup> Federal Law 193-FZ "On state support for entrepreneurial activity in the Arctic zone of the Russian Federation", dated July 13, 2020. *Rossiyskaya gazeta* (rg. ru). Available at: https://rg.ru/2020/07/16/193-fz-ob-arkticheskoy-zone-dok.html



Figure 1. Borders of the Arctic zone of the Russian Federation, 2021

Note: the territory of the Arctic zone of the Russian Federation is highlighted in blue. Source: Compiled on the basis of Esri CIS spatial data.

Discussions about the uncertainty of the "arctic" criteria of the territories and borders of the Arctic arise regularly both in the scientific community and in public administration (Zhukov et al., 2018; Pilyasov et al., 2018; Kochemasova et al., 2019; Emel'yanova, 2019). Russian scientists offer many scientific approaches to the identification of the southern land borders of the Russian Arctic (Lukin, 2014; Toskunina et al., 2013). Let us note, for example, astronomical (according to the latitude of the Arctic Circle 6633'N) and other options (60th, 65th, 70th parallel of the Northern Hemisphere); bioclimatic (according to the level of discomfort of natural living conditions, according to the July isotherm +10°C); physical and geographical (according to the geographical differentiation of territories and landscapes); administrative (according to territorial and administrative boundaries) (Lukin, 2019); geo-cultural (according to settlement, land use, development of ethnoculture) (Lukin,

2019); geopolitical (according to the availability of access to the seashore of the Arctic Ocean); geo-economic (according to the complexity of the functioning of the economy, taking into account the development of the NSR; Voronenko, Greyzik, 2019; Leonov, Zaostrovskikh, 2021), northern import, modernization of the Arctic economy (Gal'tseva et al., 2020); social (taking into account demography, the standard of living and quality of life) (Lukin, 2019).

Let us focus on several significant works of recent years, which substantiate a set of criteria for determining the boundaries of the Arctic.

Yu.F. Lukin's monograph The Diverse Arctic in the Flow of Time and Meanings (Lukin, 2019) uses several interrelated natural-geographical, socioeconomic and political-legal criteria: the Arctic Circle (66°33'44"N); geographical differentiation of Arctic landscapes and zoning of territories; naturalclimatic criteria; internal administrative-territorial borders of entities and external borders of territorial

waters, exclusive economic zones of Arctic states; cultural and ethnic landscape; arctic societies; economics; geopolitics. Yu.F. Lukin notes that the common borders of the Arctic, defined on the basis of the use of natural and climatic indicators, as well as cultural anthropology, ethnology, and geopolitical claims, almost never coincide and are a permanent, conflict-causing factor among scientists, politicians, managers, in public administration and geopolitics.

*M.A. Zhukov and colleagues* proposed clear natural and economic criteria for the allocation of the AZRF with an application algorithm taking into account the developments of specialized scientific organizations<sup>7</sup>. The criteria are presented in the 2015<sup>8</sup>–2017 publications on the website "Arktika segodnya" [Arctic Today], in journals (Zhukov et al., 2017b) and monographs (Zhukov et al., 2018):

1. *Latitudinal position criteria* – attribution of the territory to subzones of UV deficiency. A territory is included in the AZRF if it has a northern position within the boundaries of the subzone of moderate UV deficiency (if this is justified by other criteria as well).

2. *Arctic and subarctic climate*, assessed by the bioclimatic characteristics of the discomfort of people's life.

3. *Arctic and subarctic landscapes*<sup>9</sup>. The location of territories within the tundra and forest tundra provides for their inclusion in the AZRF, with the exception of the territories of Kamchatka Krai and the Okhotsk coast. The location of territories within the northern taiga provides for the possibility of their inclusion in the AZRF (if this is justified by other criteria).

4. Access to the coast of the Arctic Ocean<sup>10</sup>.

5. *CAFF-border* as an additional criterion justifying the inclusion of territories in the AZRF (if this is justified by other criteria).

6. Arctic specifics of economic systems: transport and economic attraction to the Northern Sea Route and being in its zone of influence; proximity to the seas of the Arctic Ocean; periphery, isolation and remoteness of Arctic economic systems from large industrial centers (old-developed regions); focal/ point-network nature of territory development; pronounced uneven settlement, concentration of people in settlements; mono- and oligopoly of the production specialization of local settlements and economic development zones, raw material orientation and the removal of a significant part of the final redistribution outside the territory; noneconomic "northern" rise in price in an extreme Arctic form, observed almost in the entire range or a very significant part of the directions of financial costs for management and life.

At the same time, M.A. Zhukov notes that nature has no borders of the Arctic, but for the most part there is a very wide "transitional area" that allows one or another administrative and municipal territorial formations to be attributed to the AZRF with a high degree of objectivity (Zhukov, 2018).

Analyzing the southern border of the Arctic as a biogeographic boundary, Doctor of Sciences

<sup>&</sup>lt;sup>7</sup> Arctic and Antarctic Research Institute of the Federal Service for Hydrometeorology and Environmental Monitoring of Russia, RAS Institute for Geography, Luzin Institute for Economic Studies – Subdivision of the Federal Research Center "Kola Science Center of the Russian Academy of Sciences", All-Russian Scientific Coordination Center "Sever" under the RF Ministry of Economic Development/ Autonomous Non-Commercial Organization "Sever".

<sup>&</sup>lt;sup>8</sup> Zhukov M.A. (2015). Materials for determining the criteria for the allocation of the Arctic zone of the Russian Federation. Expert Council on the Arctic and Antarctic under the Federation Council. Available at: https://www.arctic-today.ru/index.php/rajonirovanie-arktiki/115-materialy-k-opredeleniyu-kriteriev-vydeleniya-arkticheskoj-zony-rossijskoj-federatsii (accessed: September 19, 2021); Zhukov M.A., Filippov V.V., Kadashova N.A., Krainov V.N., Telesnina V.M. (2016). Criteria for the allocation of the Arctic zone of the Russian Federation and the algorithm of their use. Available at: https://arctic-today.ru/index.php/biblioteka (accessed: September 19, 2021).

<sup>&</sup>lt;sup>9</sup> According to the Arctic and Antarctic Research Institute of the Federal Service for Hydrometeorology and Environmental Monitoring of Russia.

<sup>&</sup>lt;sup>10</sup> According to the opinion of the Arctic and Antarctic Research Institute of the Federal Service for Hydrometeorology and Environmental Monitoring of Russia.

(Geography) A.A. Tishkov believes that the decision on the composition of the AZRF is "not the result of a physical and geographical, medical and biological or ecological scientific study, but a political act that takes into account natural, social, demographic and political realities, as well as the convenience of public administration" (Tishkov, 2012). The natural borders of the Arctic are not suitable for public administration due to the instability caused by climate change.

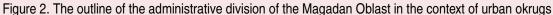
Thus, with a variety of approaches to establishing the southern border of the Russian Arctic, both foreign and Russian scientists take into account the governability factor (Vasil'ev, Selin, 2014); therefore, there remains an opportunity to expand the boundaries of the AZRF. According to A.N. Pilyasov, if the northern legislation was developing in Russia at the pace at which the Arctic is developing, then no "waves" up into the Arctic, would never have arisen in the Northern regions. The socio-economic zone of the Arctic should be considered as a single region and take into account the close connection of the Arctic territories with the North of Russia (Pilyasov et al., 2018).

The essence of almost all studies boils down to the following: the mechanisms and laws of socioeconomic development of the Arctic are so specific (Larsen, Fordahl, 2015; Huskey, 2006; Petrov et al., 2016) that it is absolutely necessary to allocate the Arctic into a separate production, to develop independent principles and mechanisms of socioeconomic development for it (Zamyatina, Pilyasov, 2017; Pilyasov, 2009).

#### **Research findings**

Based on the opinions of reputable foreign and Russian scientists, we examined important characteristics of the regions (municipal formations) included in the AZRF and compared them with the





Source: Website of the Magadan Oblast Government. Available at: https://www.49gov.ru/our\_region/municipalites/

Table 1. Characteristics of the "Arctic" municipalities of the Magadan Oblast	Sigi tigi       Gi tigi         Area, thousand sq. km         Area, thousand sq. km         Distance to Magadan, km         Distance to Magadan, km         Population as ot January 1, sothernary 1, sothernary 1, sothernary 2, sotherm, 200, people         Morthern latitude, degreees         Morthern latitude, degreees         Potential         Bage July isotherm, game         Bage July isotherm, game         Bage July isotherm, game         Bage July isotherm, game         Bage July isotherm, game	Vennexity102:053518760.0212:260.5-(COMs); marine biological resources. firon resources - about 760 million tons).Borders on Chukotka Autonomous Okrug. Zones of the Arctic mountain taiga, tundra and forest tundra. Permafrost. In the south there is an access to the coast of Gizhigin Bay of the Sea of Okhotsk. About 75% of the population are indigenous small- numbered peoples of the North (ISNPs). There is no centralized power supply. Passenger transportation by air only. Cargo delivery in summer – by sea and by air, in winter – by air, if there is a winter road, then by motor transport.	nansky60.458049630.0813.660.8- 64.8Silver, gold, tin, lead, zinc, brown and hard coal, COMs. <i>Promising objects: deposits of the</i> above minerals.Continental climate. Zone of tundra forests and taiga open woodland. In the south-east there is an access to the coast of distribution above minerals.	Ansky       91.8       500       2124       0.02       15.4       62.0-       Energy potential. Promising objects: million tons, Bakhapchinskoye deposit and Malinovaya zone (tungsten) - 125 thousand       Borders on the Republic of Sakha (Yakutia) and Chukotka         Ansky       91.8       500       2124       0.02       15.4       62.0-         Inilion tons, Bakhapchinskoye deposit and Malinovaya zone (tungsten) - 125 thousand       App and Ust-Srednekanskaya HPP cascade.       PP and Ust-Srednekanskaya HPP cascade.	In the second of the second of the second of the second of the mountain tundra zoneIn the second of the mountain tundra zoneIn the second of the mountain tundra zoneIn the second of the mountain tundra zoneIn the second of the	Sources: Investment passports of municipal formations as of January 1, 2021: Susumansky Urban Okrug. Available at: http://susumanskiy-rayon.ru/economy/invest/investpasport//; Srednekansky Urban Okrug. Available at: http://admmosrednekan.ru/economy/socialeconomy/pasport-munitsipalnogo-obrazovaniya/; common/upload/30/editor/file/PASPORT_MO_za_2020gpdf/; Omsukchansky Urban Okrug. Available at: https://sevensk.49gov.ru/ N.V., Sharypova O.A. (2020). Mineral resource complex of the Far North-East of Russia: Prospects and conditions for development. <i>Mineral nye resursy Rossii. Ekonomika i upravlenie</i> , 4–5,
	Municipal formation – urban okrug	Severo-Evensky	Omsukchansky	Srednekansky	Susumansky	Sources: Investr Urban Okrug. A common/uploac N.V., Sharypova

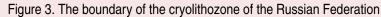
characteristics of Severo-Evensky, Omsukchansky, Srednekansky, Susumansky urban okrugs of the Magadan Oblast *(Fig. 2)*. The natural and economic criteria for the allocation of the AZRF proposed by M.A. Zhukov are taken as a basis. The comparison was carried out in accordance with the quantitative expressions of the criterion in the Arctic regions of Russia (if available) or with the actual values of the indicators (if the quantitative criterion is absent).

The municipal formations under consideration are characterized by a low number and density of population and are located at a distance from the

Table 2. Geographical coordinates of the Arctic territories of the RussianFederation and municipalities of the Magadan Oblast

DE constituent entitu/municipal formation	Northern latitude,
RF constituent entity/municipal formation	degrees
Chukotka Autonomous Okrug	61.8–71.5
Yamalo-Nenets Autonomous Okrug	63.3–73.5
Municipal formation "Momsky District" (Republic of Sakha (Yakutia))	64.0–67.8
Rural settlement "Settlement of Yukta" (Krasnoyarsk Krai)	63.3
Rural settlement "Settlement of Kislokan" (Krasnoyarsk Krai)	63.0
Rural settlement "Settlement of Surinda" (Krasnoyarsk Krai)	62.0
Severo-Evensky Urban Okrug	60.5–66.0
Omsukchansky Urban Okrug	60.8–64.8
Srednekansky Urban Okrug	62.0–65.4
Susumansky Urban Okrug	62.0–64.5
Source: https://vandex.ru/maps/	





Source: Surprises of "eternal ice". Available at: https://scientificrussia.ru/articles/syurprizy-vechnogo-lda

Region	2005	Rank in the RF 2005	2010	Rank in the RF 2010	2015	Rank in the RF 2015	2017	Rank in the RF 2017	2019	Rank in the RF 2019
Arctic regions*			1							
Nenets Autonomous Okrug	10.1	2	10.0	3	8.1	2	14.9	10	9.7	2
Murmansk Oblast	13.8	8	14.7	8	10.0	3	13.6	6	11.2	4
Yamalo-Nenets Autonomous Okrug	13.3	6	9.7	2	13.3	9	14.5	8	15.2	20
Taymyrsky Dolgano-Nenetsky District	5.7	1	4.7	1	7.9	1	6.5	1	6.9	1
Chukotka Autonomous Okrug	10.9	3	11.1	4	12.4	6	10.3	2	10.8	3
<i>Magadan Oblast,</i> including urban okrugs**:	13.6	7	16.7	13	15.0	16	12.3	3	12.7	7
Severo-Evensky	12.1	_	14.5	_	15.7	-	12.3	_	12.2	-
Omsukchansky	16.3	_	23.7	_	15.5	-	13.4	_	13.6	-
Srednekansky	18.6	_	20.7	_	18.3	_	15.2	_	15.4	_
Susumansky	16.0	_	23.5	_	15.9	-	12.9	_	13.1	_

Table 3. Average monthly temperature in July in a number of regions included in the AZRF and in the Magadan Oblast, °C

\*\*Data of the average July isotherm (source: http://www.pogodaiklimat.ru/archive.php; https://www.gismeteo.ru/diary)

regional center *(Tab. 1)*. The population of the districts is decreasing annually. In the development of a rich natural resource potential (Galtseva, Sharypova, 2020), the drive-in drive-out work practices prevail.

### Uniformity of geographical and climatic characteristics of municipalities of the Magadan Oblast and the Arctic territories of the Russian Federation

*a)* Geographical location. The municipal formations are located in the range of the northern latitude close to the interval of the northern latitude of the territories of the AZRF. That is, the northern borders of urban okrugs of the Magadan Oblast are located above the southern points of some territories of the AZRF (*Tab. 2*).

*b) Extreme natural and climatic conditions.* Magadan Oblast districts are characterized by almost ubiquitous permafrost (*Fig. 3*).

*Table 3* provides information on the average monthly temperature in July in the RF Arctic

territories and the data on the Magadan Oblast and its municipal formations. Only two RF constituent entities out of those, whose entire territory is in the Arctic, meet the criterion of the average July temperature ranging from 10°C and below. The Magadan Oblast, including three of the four districts we are considering, is characterized by the temperature conditions that in some years are worse, in comparison with certain Arctic regions.

There is no clear trend of an increase or decrease in the July temperature. From 2005 to 2019, the average July isotherm in the Magadan Oblast as a whole decreased by 1°C. In the Omsukchansky, Srednekansky and Susumansky urban okrugs of the Magadan Oblast, there is a decrease in the average July isotherm by 3°C. In 2017, the Magadan Oblast ranked third among RF constituent entities in terms of the average monthly temperature in July.

*c)* Ultraviolet deficiency. Half of the territory of the Magadan Oblast, including the areas under consideration, is located within the boundaries of

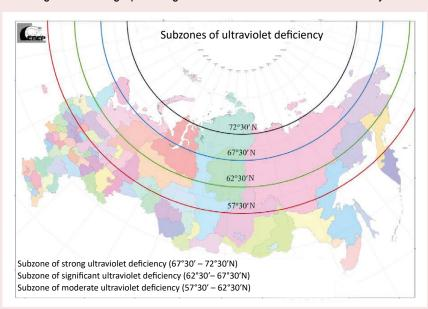


Figure 4. Cartographic diagram "Subzones of ultraviolet deficiency"

Source: Zhukov M.A., Krainov V.N. (2018). *Opredelenie sostava Arkticheskoi zony Rossiiskoi Federatsii* [Determining the composition of the Arctic zone of the Russian Federation]. Syktyvkar: Komi respublikanskaya akademiya gosudarstvennoi sluzhby i upravleniya.

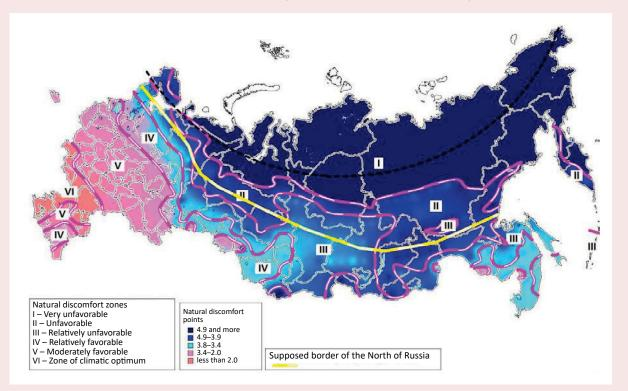



Figure 5. Cartographic diagram "The influence of the natural conditions of the territory of the Russian Federation on the living conditions of the population (integrated map)"

Source: Zhukov M.A., Krainov V.N. (2018). *Opredelenie sostava Arkticheskoi zony Rossiiskoi Federatsii* [Determining the composition of the Arctic zone of the Russian Federation]. Syktyvkar: Komi respublikanskaya akademiya gosudarstvennoi sluzhby i upravleniya.



Source: Lugovaya E.A., Aver'yanova I.V. (2020). Assessing tension coefficient of body adaptation reserves under chronic exposure to factors existing in polar regions. *Health Risk Analysis*, 2, 101–109.

the subzone of significant ultraviolet deficiency  $(62.3-67.3^{\circ}N)$ , which allows them to be included in the group of circumpolar (Arctic) territories *(Fig. 4)*.

*d) Bioclimatic characteristics.* Due to the harsh natural and climatic conditions, the Magadan Oblast belongs to a very unfavorable zone for human habitation with an index of 4.9 points or more *(Fig. 5).* 

According to researchers at the Scientific Research Center "Arktika", Far Eastern Branch of the Russian Academy of Sciences, the discomfort of living in the Magadan Oblast, determined by the "cost of adaptation" indicator<sup>11</sup>, is higher (Maksimov, 2006; Lugovaya, Averyanova, 2020) than in Chukotka Autonomous Okrug included in the Arctic (*Fig. 6*). The indicator is calculated taking into account natural-climatic, economic-geographical, socio-economic and biomedical factors.

We have already noted that in the Pacific sector, the zone of the Far North is somewhat "sliding" to the south. As a result, the living conditions in the Pacific sectors of the Arctic and sub-Arctic are more difficult than in the Yakut sectors (Leonov, 2013).

#### Similarities of socio-economic development issues

The districts of the Magadan Oblast and the Arctic regions are united by the similarity of socioeconomic problems that are due to geographical and climatic conditions.

Russia's Arctic territories can be divided into a group of old industrial regions (Murmansk Oblast, Arkhangelsk Oblast, Krasnoyarsk Krai – Norilsk Industrial and Taimyrsky municipal districts) and a group of regions of relatively recent large-scale industrial development (Nenets Autonomous Okrug, Yamalo-Nenets Autonomous Okrug, Arctic uluses of the Republic of Sakha (Yakutia), Chukotka Autonomous Okrug). The beginning of the development of the Arctic territory and the age of the branches of specialization influence modern socio-economic development in the region (Gal'tseva et al., 2015). The main branches of industrial specialization of the Russian Arctic are mining, ferrous and non-ferrous metallurgy, to a lesser extent – fishing and woodworking industries (Chanysheva et al., 2021). The main characteristics of the current socio-economic situation of the Magadan Oblast, reflecting the economic criteria for the allocation of the AZRF, are as follows:

*a) single-industry economy* based on the extraction of gold and silver and dependent on the

<sup>&</sup>lt;sup>11</sup> Suitability of the territory for living there.

situation on global raw materials markets, the future of which is also associated with the development of mineral resources;

b) low purchasing power of high per capita incomes in the region, taking into account the significant amount of the subsistence level (*Tab. 4*), which reduces the standard of living and causes migration outflow (Gal'tseva et al., 2020; Belevskikh, Tvahova, 2021);

Table 4. The subsistence level of the ablebodied population in the regions of the AZRF and the Magadan Oblast

Region	IV quarter 2020, rubles	Rank among the RF constituent entities						
Arctic regions								
Nenets Autonomous Okrug	22971	2						
Murmansk Oblast	18438	7						
Yamalo-Nenets Autonomous Okrug	17407	6						
Chukotka Autonomous Okrug	24711	1						
Magadan Oblast 22027 4*								
* Kamchatka Krai ranks third (22535 rubles).								
Source: Federal State S	Statistics Service	. Available at: https://						
rosstat.gov.ru/vpm								

c) isolation and remoteness of municipal economic systems, which is especially pronounced in Severo-Evensky Urban Okrug, where only small aircraft can be used in the absence of winter roads. Regional centers in Severo-Evensky, Omsukchansky, Srednekansky, Susumansky urban okrugs have air communication with the regional center. Low transport accessibility compromises the access of the population to social services;

*d) fragmented development of territories.* Currently, the development of natural resources is carried out mainly in areas that have roads and energy sources. Part of the region's territory, including Severo-Evensky Urban Okrug and the northern part of Srednekansky Urban Okrug, is characterized by low transport and energy accessibility, which leads to even higher financial costs in all types of economic activity; e) uneven settlement, population concentration in the regional center (Magadan – 66.0% of Magadan Oblast population) and district centers of urban okrugs (urban-type settlement of Omsukchan – 76.7% of the okrug's population; urban-type settlement of Evensk – 72.0%, urban-type settlement of Seimchan – 93%, town of Susuman – 64.5%);

*f)* objectively increased costs of doing business (a feature of the Arctic economy); thus, the average actual cost of construction of one square meter of the total area of residential premises in the Magadan Oblast is 1.9 times higher than the Russian average (Favstritskaya, 2021);

g) a high share of infrastructure facilities in the development of new large promising mineral deposits; for example, the development of Omolonsky iron ore area (Severo-Evensky Urban Okrug) requires constructing a seaport/berth in the village of Evensk, a road (160 km), a 220 kV power line (170 km). The costs of infrastructure creation, including geological exploration, licensing, and construction of a mining and processing integrated plant account for over 50% of the total required investments.

# Access of municipal districts to the coast of the Arctic Ocean

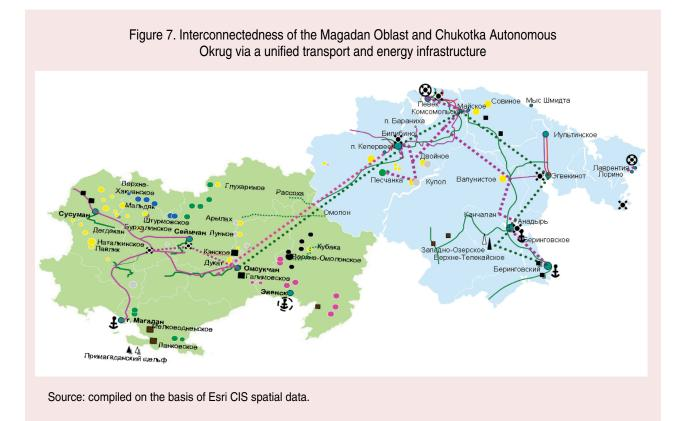
A number of Arctic territories already included in the list do not have access to the Arctic Ocean. However, the water system of the Magadan Oblast is part of the Arctic water system (85% of the region is occupied by the territory of the Kolyma catchment area, which falls into the Arctic Ocean). With the intensification of traffic along the NSR, river navigation and road transportation will develop, which will change the pattern of deliveries to remote Arctic and northern regions of the Far East. The Magadan ice-free seaport adapted for year-round transportation of goods, along with highways, taking into account winter roads, make it possible to carry out the main delivery of goods to the Arctic via meridional transport routes through the Magadan Oblast (Baklanov, Romanov, 2015).

There are grounds to include the city of Magadan into the strongholds of the NSR of the "second order". The creation of modern infrastructure in the NSR and meridian directions will contribute to the implementation of resource projects, which, as a result, will provide an additional impetus to the socio-economic development of the Arctic and Arctic regions of the North-East of Russia.

Connectivity of the municipalities of the Magadan Oblast and the Arctic regions of the Far Eastern Federal District (Far Eastern Federal District) with a single infrastructure

Currently, the Kolyma Highway and the Magadan seaport are already being used to supply cargo to the Arctic regions of the Republic of Sakha (Yakutia). The Magadan Oblast and the Republic of Sakha (Yakutia) are connected via the current Federal Automobile Highway R504 "Kolyma" with a length of 2,032 km, of which 1,197 km go through the territory of the Republic of Sakha (Yakutia), and 835 km – through the Magadan Oblast. The construction of the Kolyma – Omsukchan – Omolon – Anadyr highway with a length of more than 1,800 km continues. The highway should provide year-round automobile communication between the Magadan Oblast and Chukotka Autonomous Okrug.

The electric power of the Kolyma power plants is supplied to Oymyakonsky ulus of the Republic of Sakha (Yakutia). The potential of two hydroelectric power plants (one of them – Ust-Srednekanskaya – is located in Srednekansky Urban Okrug) with excess capacity is necessary for the implementation of large energy-intensive projects for development of natural resources in Chukotka Autonomous Okrug. Currently, a project for the construction of a power line from the Magadan Oblast to Chukotka Autonomous Okrug is being discussed (*Fig. 7*).



Let us summarize the results of the comparisons made on the natural and economic criteria for inclusion of territories in the AZRF according to the algorithm proposed by M.A. Zhukov (*Tab. 5, 6*).

According to natural criteria, we observe an almost complete compliance of the characteristics, with the exception of the criterion of location of municipal districts within the CAFF boundaries. According to economic criteria, we note almost complete compliance here as well, with the exception of the criterion of proximity to the seas of the Arctic Ocean. It is worth noting that the territories already included in the Russian Arctic also do not meet all the criteria (Zhukov et al., 2017a).

The development of promising facilities in the considered urban okrugs will significantly improve the socio-economic situation throughout the Magadan Oblast due to an increase in industrial production and tax collection, a decrease in the subsidization of the regional budget, and an increase in the number of population. However,

Table 5. Comparison of the characteristics of Magadan Oblast territories with the natural criteria for inclusion in the AZRF

	C	zones of leficiency hern latif	/	Bioclim	atic characteri discomfort	stics of	ıry		
Urban okrug	strong 67°30′-72°30′	significant 62°30′–67°30′	moderate 57°30′–62°30′	Relatively unfavorable discomfort zone	Unfavorable zone of natural discomfort	Very unfavorable zone of natural discomfort	Location of the territories within tundra	Location of the territories within the northern taiga	Location within the CAFF boundary
Severo-Evensky	-	+	-	-	-	+	+	+	-
Omsukchansky	-	+	-	-	-	+	+	+	-
Srednekansky	-	+	-	-	-	+	+	-	-
Susumansky	-	+	-	-	-	+	+	+	-

		Arctic specifics of economic systems									
Urban okrug	transport and economic attraction of territories to the NSR	proximity of municipal districts to the seas of the Arctic Ocean	periphery, isolation and remoteness of economic systems from large industrial centers	focal or point-network nature of territory development	pronounced unevenness of settlement, concentration of people in settlements	Single-industry orientation of economic development zones, raw material orientation and removal of final processing outside the territory	non-economic extreme "northern" appreciation				
Severo-Evensky	+	-	+	+	+	+	+				
Omsukchansky	-	-	+	+	+	+	+				
Srednekansky	+	-	+	+	+	+	+				
Susumansky	+	-	+	+	+	+	+				

 Table 6. Comparison of the characteristics of Magadan Oblast territories

 with the economic criteria for inclusion in the AZRF

	Project implementation options					
Indicator	Basic option without benefits	Taking into account the benefits of the SEZ	Taking into account Arctic benefits			
Current production costs for 10 years, %	100	95.4	84.1			
Total investments, %	100	82.4	82.4			
Costs for 10 years of production, total %	100	92.5	83.8			
Payback period, years	10	8.6	7.8			
Total cost savings for the implementation of the project, million USD	-	433	936			
Source: own assessment.	·					

Table 7. Changes in project indicators relative to the basic option

given the remoteness of the territories and their underdevelopment, additional preferences are required so as to attract investors; Arctic benefits represent one of the options of such preferences.

## Effects of the inclusion of northern urban okrugs of the Magadan Oblast in the AZRF

*Investment effects.* Let us evaluate the effectiveness of the current state Arctic preferences<sup>12</sup> for the investor on the example of the development of Yuzhno-Omolonsky iron ore area, a large promising facility in Severo-Evensky Urban Okrug. The object is 160 km away from the coast. The import of goods and the export of finished products require building a road and a seaport/berth (currently there is an offshore discharge of cargo there), power supply requires constructing a power line or a power plant.

AZRF residents are provided with tax benefits (land, profit, mining, property); benefits for insurance premiums; exemption from customs duties; simplification of legal regulation of labor relations. Taking into consideration the fact that income tax benefits are valid for 10 years from the moment of the income receipt, we made a comparative assessment of the effectiveness of the project implementation in different tax and customs regimes over the same period. The evaluation results indicate a reduction in costs by 16.2%, a reduction

in the payback period of costs by almost 2.2 years *(Tab. 7)*. In the conditions of the Special Economic Zone (SEZ) regime in the Magadan Oblast<sup>13</sup>, cost savings will be only 7.5%, and the payback period is 1.4 years lower than the base option. Thus, using the benefits for investment projects in the AZRF, the investor will be able to reduce costs compared not only with the basic version of tax and customs payments, but also with the benefits in force until 2025 in the conditions of the SEZ in the Magadan Oblast.

When the proposed territories are included in the AZRF, the following *socio-economic effects for the region* are expected in the course of development of large deposits:

- high-performance jobs will be created;

population outflow (including due to the influx of migrant workers) will be curbed;

- tax revenues will be increased;

 infrastructure will be created so as to develop deposits that will be used by related industries and inhabitants (roads, power lines, etc.);

– wages will grow due to the application of a higher locality pay rate and northern allowances. It will be fair for Magadan Oblast districts to have the same current locality pay rate (2) and the amount of northern allowances (100%) as the nearest Arctic region – Chukotka Autonomous Okrug.

<sup>&</sup>lt;sup>12</sup> Federal Law 193-FZ "On state support for entrepreneurial activity in the Arctic zone of the Russian Federation", dated July 13, 2020. *Rossiyskaya gazeta* (rg.ru). Available at: https://rg.ru/2020/07/16/193-fz-ob-arkticheskoy-zone-dok. html

<sup>&</sup>lt;sup>13</sup> In the calculations, SEZ benefits are also extended for 10 years. The operation of the SEZ regime in the region has already been extended twice, it is possible to further extend the SEZ regime from 2025 to 2030.

As a result, wages will increase 1.2-fold in Susumansky, Srednekansky and Omsukchansky districts, and 1.1-fold in Severo-Evensky District.

*Ethnic effects* will be expressed in support for the development of traditional economic sectors of the indigenous small-numbered peoples of the North, since in three of the four urban okrugs of the Magadan Oblast under consideration (Severo-Evensky, Omsukchansky, Srednekansky) the share of ISNPs is from 10 to 75% of the total population. The inclusion of the municipalities under consideration in the AZRF will increase the effectiveness of addressing such tasks as supporting ethno-cultural projects, infrastructure development as a way to retain ISNPs in traditional industries, increasing the prestige of traditional economic sectors, etc. (Tishkov et al., 2016; Gal'tseva et al., 2017).

#### Conclusions

In the course of the study, we substantiated the economic feasibility of including four urban okrugs of the Magadan Oblast in the list of Arctic territories of the Russian Federation. Due to the fact that Russia has no legally established criteria for including territories in the AZRF and their values, the expediency of such inclusion is based on identifying the compliance of the climatic, economic characteristics and specifics of economic activity of the considered urban okrugs with the features of AZRF regions, namely:

- geographical location of areas in the *permafrost zone* in combination with the boundaries of northern latitude, landscapes, the average July isotherm;

- location in a very unfavorable zone of natural discomfort (4.9 points or more); due to a harsh climate, the living conditions in these areas are among the most severe ones;

- interregional connectivity and unity of economic complexes with territories already included in the AZRF, primarily Chukotka Autonomous Okrug and the Republic of Sakha (Yakutia); - *participation in the development of the NSR* due to the active development and use of meridional transport routes with a non-freezing port and rivers of the Magadan Oblast.

The inclusion of four municipalities of the Magadan Oblast in the Arctic is substantiated taking into account the significant infrastructural and unique natural resource potential.

The multifactorial extremity and the fact that, according to most parameters, the considered urban okrugs of the Magadan Oblast are in much worse conditions than the regions of Russia already classified as Arctic territories can be considered the basis for changing the southern border of the AZRF. The inclusion of four municipal formations of the Magadan Oblast in the Arctic will provide the following benefits:

ensure the unity of the natural and economic systems of the Magadan Oblast and neighboring regions – Chukotka Autonomous Okrug and the Republic of Sakha (Yakutia);

- attract investors for the implementation of major projects in the field of subsoil use in the Arctic with the help of preferential conditions;

*improve the quality of life* for those living and working in municipal formations of the Magadan Oblast;

- *stabilize the population of the territory* at a level sufficient to reduce social tension and promote sustainable development;

- provide support for the implementation of social projects;

- promote the development of traditional economic sectors that ensure increased employment and self-employment of the indigenous smallnumbered peoples of the North living in these urban okrugs.

After their inclusion in the AZRF, the regions of the Magadan Oblast will contribute to the fulfillment of Arctic functions – those related to mining, transport, and preservation of the economic paradigm of the indigenous peoples of the North.

### References

- Armstrong T., Rogers G., Rowley G. (1978). *The Circumpolar North. A political and economic geography of the Arctic and Sub-Arctic.* London: Methuen and Company.
- Baklanov P.Ya., Romanov M.T. (2015). Geopolitical factors of long-term development of Russia's eastern Arctic regions. *Vestnik SVNTs DVO RAN=Bulletin of the North-East Scientific Center, Russia Academy of Sciences Far East Branch*, 1, 95–99 (in Russian).
- Belevskikh T., Ivanova M. (2021). Recent trends of human presence in the Arctic area (as exemplified by Murmansk region, Russia). In: *IOP Conference Series: Earth and Environmental Science*. DOI: 10.1088/1755-1315/678/1/012015
- Chanysheva A., Kopp P., Romasheva N., Nikulina A. (2021). Migration attractiveness as a factor in the development of the Russian arctic mineral resource potential. *Resources*, 10(6). DOI: 10.3390/resources10060065
- Emel'yanova E.E. (2019). System problems and directions of municipal development of the Russian Arctic. *Arktika i Sever=Arctic and North*, 35, 79–93. DOI: 10.17238/issn2221-2698.2019.35.79 (in Russian).
- Favstritskaya O.S. (2021). Housing markets of Russia's Far North East regions: There is still no investment. Why? *Regional'naya ekonomika: teoriya i praktika=Regional Economics: Theory and Practice*, 19(4), 665–692 (in Russian).
- Gal'tseva N.V., Favstritskaya O.S., Sharypova O.A. (2015). Monostructural development of economy at the Arctic territories: Russian and foreign experience. *Vestnik SVNTs=Bulletin of the North-East Scientific Center, Russia Academy of Sciences Far East Branch*, 3, 109–118 (in Russian).
- Galtseva N.V., Favstritskaya O.S., Sharypova O.A. (2020). Prospects for modernization of regional economies in remote regions of Far North-East Russia. *Regional Science Policy and Practice*. DOI 10.1111/rsp3.12288
- Gal'tseva N.V., Kolomiets O.P., Favstritskaya O.S. (2017). Socioeconomic situation of the indigenous small peoples in the Chukotka Autonomous Okrug: Status and prospects. *Uroven' zhizni naseleniya regionov Rossii=Living Standards of the Population in the Regions of Russia*, 2(204), 90–94 (in Russian).
- Gal'tseva N.V., Sharypova O.A. (2020). Mineral resource complex of the Far North-East of Russia: Prospects and conditions for development. *Mineral'nye resursy Rossii. Ekonomika i upravlenie=Mineral Resources of Russia. Economics and Management*, 4–5, 64–68 (in Russian).
- Huskey L. (2006). Limits to growth: Remote regions, remote institutions. Annals of regional science, 40, 151–182.
- Ingold T. et al. (2019). "Arctic". Encyclopedia Britannica. Available at: https://www.britannica.com/place/Arctic.
- Khodachek A.M. (2021). Prospects of socio-economic development of the Arctic zone of the Russian Federation. *E3S Web of Conferences*. DOI 10.1051/e3sconf/202124701070
- Kochemasova E.Yu., Zhuravel' V.P., Sedova N.B. (2019). On scientific approaches to the Arctic boundaries' delimitation. *Arktika i Sever=Arctic and North*, 35, 158–169. DOI: 10.17238/issn2221-2698.2019.35.158 (in Russian).
- Larsen J.N., Fondahl G. (2015). Arctic Human Development Report: Regional Processes and Global Linkages. Copenhagen: Nordisk Ministerrad, Available at: http://library.arcticportal.org/1840/1/AHDRFULLTEXT01.pdf
- Leonov S.N. (2013) Development of the Arctic of the Far East: The established model and the role of the state. *Trudy* Bratskogo gosudarstvennogo universiteta. Seriya: Ekonomika i upravlenie=Proceedings of Bratsk State University. Series: Economics and Management, 1, 9–15 (in Russian).
- Leonov S.N., Zaostrovskikh E.A. (2021). Impact of the ports of the Northern Sea route on the development of focal zones of the Russian Eastern Arctic. In: *IOP Conference Series: Earth and Environmental Science*. DOI: 10.1088/1755-1315/666/6/062115
- Lugovaya E.A., Aver'yanova I.V. (2020). Assessing tension coefficient of body adaptation reserves under chronic exposure to factors existing in polar regions. *Health Risk Analysis*, 2, 101–109. DOI: 10.21668/health. risk/2020.2.11.eng
- Lukin Yu.F. (2014). Status, composition, population of the Russian Arctic. *Arktika i Sever=Arctic and North*, 15, 57–96 (in Russian).

- Lukin Yu.F. (2019). *Mnogolikaya Arktika v potoke vremeni i smyslov* [The Diverse Arctic in the Flow of Time and Meanings]. Arkhangel'sk: Severnyi (Arkticheskii) federal'nyi universitet imeni M.V. Lomonosova. 241 p.
- Maksimov A.L. (2006). *Kontseptual'nye i metodicheskie podkhody k kompleksnomu raionirovaniyu territorii s ekstremal'nymi usloviyami prozhivaniya* [Conceptual and Methodological Approaches to Complex Zoning of Territories with Extreme Living Conditions]. Magadan: SVNTs DVO RAN. 54 p.
- Nuttall M. (2005). Encyclopedia of the Arctic. Volume 1 A-F. Routledge New York and London.
- Osherenko G., Young O.R. (1989). *The Age of the Arctic: Hot Conflicts and Cold Realities*. Cambridge: Cambridge Univ. Press.
- Petrov A. et al. (2016). Arctic sustainability research: Toward a new agenda. Polar Geography, 39(3), 165–178.
- Pilyasov A.N. (2009). *I poslednie stanut pervymi. Severnaya periferiya na puti k ekonomike znaniya* [So the Last Shall Be First. The Northern Periphery on the Way to the Knowledge Economy]. Moscow: URSS. 542 p.
- Pilyasov A.N., Zamyatina N.Yu., Ivlieva O.D. et al. (2018). *Arkticheskoe pravo Rossii: Kakim emu byt'? Izdatel'skie resheniya* [Arctic Law of Russia: What Should It Be Like? Publishing Solutions].
- Soldatkin E.I., Zhukov M.A., Telesnina V.M., Vostrikov D.S. (2002). Canada's experience in solving the problems of the Northern territories. In: *Korennye narody Kanady, neft' i zakon: sb. zakonodatel'nykh aktov Territorii Yukon* [Indigenous peoples of Canada, oil and law: Collection of legislative acts of the Yukon Territory] (in Russian).
- Tishkov A.A. (2012). "The Arctic Vector" in conservation of terrestrial ecosystems and biodiversity. *Arktika: ekologiya i ekonomika=Arctic: Ecology and Economy*, 2(6), 28–43 (in Russian).
- Tishkov V.A., Kolomiets O.P., Martynova E.P. et al. (2016). Rossiiskaya Arktika: korennye narody i promyshlennoe osvoenie [The Russian Arctic: Indigenous Peoples and Industrial Development]. Moscow – Saint Petersburg: OOO "Nestor-Istoriya".
- Toskunina V.E., Gubina O.V., Provorova A.A., Karmakulova A.V., Voronina L.V. (2013). Several approaches to the determination of the southern border of the Arctic zone of the Russian Federation. *Ekonomicheskie i sotsial'nye peremeny: fakty, tendentsii, prognoz=Economic and Social Changes: Facts, Trends, Forecast,* 6(30), 69–78 (in Russian).
- Vasil'ev V.V., Selin V.S. (2014). Method of integrated environmental management zoning and allocation of the southern border of the Russian Arctic. Vestnik Kol'skogo nauchnogo tsentra RAN=Bulletin of the Kola Science Center of the Russian Academy of Sciences, 1, 64–71 (in Russian).
- Voronenko A.L., Greizik S.V. (2019). Prospects of cooperation between Russia and North-East Asian countries in the Arctic region. *Arktika i Sever*=Arctic and North, 35, 60–78. DOI: 10.17238/issn2221-2698.2019.35.60 (in Russian).
- Zamyatina N.Yu., Pilyasov A.N. (2017). A new interdisciplinary area of study: Arctic regional science. *Region: ekonomika i sotsiologiya=Region: Economics and Sociology,* 3, 3–30 (in Russian).
- Zhukov M.A. (2018). Public service activities towards the definition of the Russian Federation Arctic Zone structure in 1989-1999. Vestnik Komi respublikanskoi akademii gosudarstvennoi sluzhby i upravleniya. Teoriya i praktika upravleniya= Bulletin of the Komi Republican Academy of Public Service and Administration. Theory and Practice of Administration, 20(25), 90–100 (in Russian).
- Zhukov M.A. Krainov V.N., Telesnina V.M. (2017a). Suggestions for optimizing the composition of the Russian Arctic in the European part of the country. Korporativnoe upravlenie i innovatsionnoe razvitie ekonomiki Severa: Vestnik Nauchno-issledovatel'skogo tsentra korporativnogo prava, upravleniya i venchurnogo investirovaniya Syktyvkarskogo gosudarstvennogo universiteta=Corporate Governance and Innovative Economic Development of the North. Bulletin of Research Center of Corporate Law, Management and Venture Investment of Syktyvkar State University, 1, 51–57 (in Russian).
- Zhukov M.A., Krainov V.N. (2018). Opredelenie sostava Arkticheskoi zony Rossiiskoi Federatsii [Determining the composition of the Arctic zone of the Russian Federation]. Syktyvkar: Komi respublikanskaya akademiya gosudarstvennoi sluzhby i upravleniya.

Zhukov M.A., Krainov V.N., Telesnina V.M. (2017b). Applied natural and economic criteria for allocation of the Russian Arctic. Korporativnoe upravlenie i innovatsionnoe razvitie ekonomiki Severa: Vestnik Nauchnoissledovatel'skogo tsentra korporativnogo prava, upravleniya i venchurnogo investirovaniya Syktyvkarskogo gosudarstvennogo universiteta=Corporate Governance and Innovative Economic Development of the North. Bulletin of Research Center of Corporate Law, Management and Venture Investment of Syktyvkar State University, 2, 43–52 (in Russian).

### Information about the Authors

Natal'ya V. Gal'tseva – Doctor of Sciences (Economics), Associate Professor, deputy director, head of laboratory, N.A. Shilo North-East Interdisciplinary Scientific Research Institute, Far Eastern Branch of the Russian Academy of Sciences (16, Portovaya Street, Magadan, 685000, Russian Federation; e-mail: galtseva@neisri.ru)

Oksana S. Favstritskaya – Candidate of Sciences (Economics), Researcher, N.A. Shilo North-East Interdisciplinary Scientific Research Institute, Far Eastern Branch of the Russian Academy of Sciences (16, Portovaya Street, Magadan, 685000, Russian Federation; e-mail: favstritskaya@neisri.ru)

Ol'ga A. Sharypova – Candidate of Sciences (Economics), Senior Researcher, N.A. Shilo North-East Interdisciplinary Scientific Research Institute, Far Eastern Branch of the Russian Academy of Sciences (16, Portovaya Street, Magadan, 685000, Russian Federation; e-mail: sharypova@neisri.ru)

Received July 28, 2021.